

Eric Balken Glen Canyon Institute 3090 East 3300 South, Suite 400 Salt Lake City, UT 84109

December 11th, 2023

Comments on Revised Draft Supplemental Environmental Impact Statement for Near-term Colorado River Operations Sent via email to CRinterimops@usbr.gov.

Dear Bureau of Reclamation:

Thank you for the opportunity to comment on the Draft Supplemental Environmental Impact Statement for Near-term Colorado River Operations.

1. Despite a good water year, the SEIS should have modeled for drier conditions.

The fate of the entire Colorado River system is in a drastic state of uncertainty. While the circumstances we face as a basin are unprecedented, they are not unpredicted. The scientific and water user community has long acknowledged that the Colorado River is over allocated, and that consumption/demand has outstripped supply for most of the past two decades¹. Furthermore, the deleterious effects of climate change have compounded this supply/demand imbalance, with numerous studies expounding the impacts of a warming basin and modeling future scenarios². Every climate study that has been done on the Colorado River Basin predicts there will be less runoff in the years to come. Leading climate scientists Jonathan Overpeck and Brad Udall have stated that "Half of the flow of the Colorado River may be lost due to climate change by mid-century."

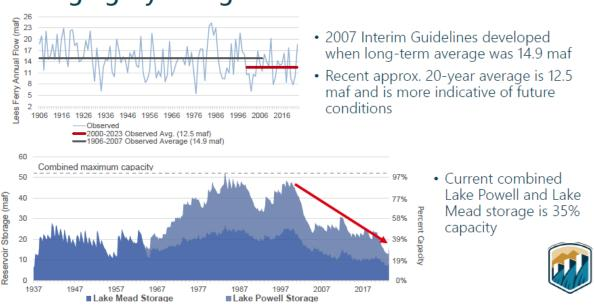
Even after the biggest snowpack and runoff in over a decade, which yielded ~170% average runoff into Lake Powell, the combined storage of Powell and Mead this summer peaked at 36% full or 17.5 million acre feet³—which isn't even enough to fill Lake Mead to 70% full. It's clear that even after a historically wet year, the system's decline is far from averted. Now is the time

¹ http://www.inkstain.net/fleck/2022/08/how-we-got-into-this-mess-on-the-colorado-river/

² https://scholar.colorado.edu/concern/parent/8w32r663z/file_sets/ng451j49n

³ Colorado River Post 2026 EIS Webinar, BOR, 2023

for actively addressing alternatives that can provide options for water managers while protecting environmental resources.



Changing Hydrologic Conditions

Figure from Colorado River Post-2026 Webinar, BOR 2023

In 2022, the prospect of Lake Powell dropping below minimum power pool within 1-2 years entered the realm of possibility, based on Reclamation's August 24-month study⁴, even with the extensive efforts to prop up the reservoir in 2021 and 2022⁵. While the tremendous water year of 2023 has boosted water storage at Powell by approximately 4.3 million acre feet⁶, we must not forget how close we came to reaching that threshold, and how likely it is to happen again given long-term climate models.

The SEIS used modeling assumptions based on the "improved hydrology" of water year 2023, and forecasts a low probability of Lake Powell and Mead dropping to critical levels through 2026, stating, "Regarding Lake Powell, under the Lower Division Proposal, 4 percent of traces show Lake Powell reaching critical levels through 2026, which is an improvement over the 8 percent of traces under the No Action Alternative." While 4% and 8% traces are indeed low, they are not zero. And Reclamation has a history of being overly optimistic when it comes to hydrologic forecasting. While it is statistically unlikely, it is within the realm of possibility that reservoirs drop to critical levels in 2026.

⁴ https://www.usbr.gov/lc/region/g4000/24mo/2022/AUG22.pdf

⁵ https://www.kuer.org/health-science-environment/2022-05-03/feds-roll-out-extraordinary-actions-to-prop-up-lake-powell

⁶ https://www.usbr.gov/uc/water/hydrodata/reservoir_data/site_map.html

2. The hydrologic reality of the Colorado River, and the need to forecast for even lower flows

The impacts of climate change on the Colorado River have been widely studied for decades, with almost every study indicating that warming temperatures in the basin have already and will continue to reduce runoff⁷. The question isn't whether or not this trend will continue, but by how much. With a wide range of future impacts, scientists have concluded that we have not yet seen the worst, with the potential to see an additional 40% of flow reductions by mid-century⁸.

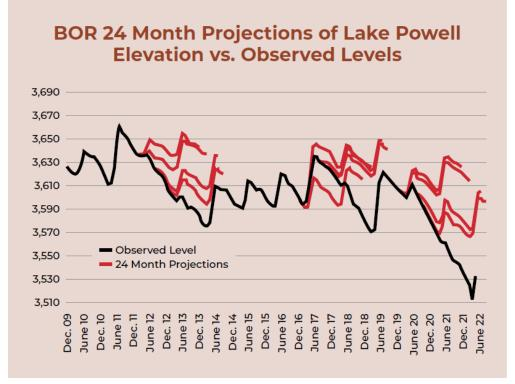
The impacts being experienced in the Colorado River are unlike anything that's been seen in this millennium, which is one of the reasons current modeling used by Reclamation, the Colorado River Mid-term Modeling System (CRMMS), informed by Colorado River Forecast Center, has proven to be overly optimistic for most of the past decade. A 2021 white paper by The Futures of the Colorado Group evaluated Colorado River projections used by the Bureau and found that the agency has consistently underestimated the impacts of climate change and overestimated the amount of water projected to flow in the Colorado River, specifically into Lake Powell.

White Paper #7⁹ states that, Reclamation's 24-month studies have **consistently overestimated runoff** of the studies' 2nd year "most probable" projection. The study found that the Bureau's "most probable projected inflows were higher than what actually occurred by as much as ~7 million acre feet (maf) in some years, and predicted reservoir elevations were also higher than what occurred in some years." This is most aptly demonstrated by White Paper #7's Figure 7, which has been reproduced below as a single graph.

⁷ https://www.usu.edu/colorado-river-research-group/files/crrg_reflections_on_two_decades.pdf

⁸ Milly, P. C., & Dunne, K. A. (2020). Colorado River flow dwindles as warming-driven loss of reflective snow energizes evaporation. Science, 367(6483), 1252-1255. Bradley Udall & Jonathan Overpeck, The Twenty-first Century Colorado River Hot Drought and Implications for the Future, 53 WATER RESOURCES RES. 2404 (2017)

⁹ https://qcnr.usu.edu/coloradoriver/files/WhitePaper_7.pdf



The above figure, showing levels of Lake Powell between December 2009 and June 2022, demonstrates how far Lake Powell water levels have declined over time, (shown in black). The red lines are Bureau of Reclamation 24 month "most probable" forecasts demonstrate a bias to overestimating the amount of water that will be in Lake Powell. Reproduced from White Paper #7, Figure 7.

The use of the 30-year statistical modeling is historically the standard for water managers, but in the Colorado River Basin it has proven to be outdated and leaves water managers and stakeholders unprepared when a series of dry years reduces the volume of supply to the reservoirs. We believe Reclamation should incorporate a wider set of data, like those used and suggested by the Futures of the Colorado Group¹⁰ and Western Water Assessment¹¹, in 24-month and 60-month projections.

3. The likelihood of future declines at Lake Powell

Climate change has already reduced the Colorado River's average annual flow roughly 20% over the past two decades, compared to the 20th Century average, resulting in dramatic water level declines at Lake Powell¹².

¹⁰ https://www.science.org/doi/10.1126/science.abo4452

¹¹ https://scholar.colorado.edu/concern/reports/8w32r663z

¹² Bureau of Reclamation. Natural Flow and Salt Data. (2022).

Flow reduction of the Colorado River at Lee Ferry	Naturalized flow at Lee Ferry
20th Century Average (1906-1999)	15.2
5% Decrease	14.4
21st Century Average 19% Decrease	12.4
20% Decrease	12.2
40% Decrease	9.1

Table 3. From 2000 to 2018, the Colorado River flowed at an average 12.4 million acre-feet per year, a roughly 20% drop in flows from the 15.2 million acre-feet experienced for most of the 20th century.

The table above summarizes the range of Colorado River flow declines projected by multiple peer-reviewed scientific papers. This material is reproduced from *A Future on Borrowed Time*¹³, an analysis of Upper Colorado River Basin water budgets. Flow declines are shown as a percent decrease from the 20th Century Average of **15.2 million acre-feet**, and both the 20th and 21st Century. Under a 40% decrease, the flow of the river is a mere **9.1 million acre-feet**.

In 2022, Reclamation took drastic steps to increase the elevation of Lake Powell, by releasing an additional 500,000 acre feet of water from Flaming Gorge Reservoir and holding back 480,000 acre feet of water from being released to Lake Mead downstream¹⁴. Even with these efforts, Reclamation projected that, under its most probable scenario, Lake Powell's elevation could drop to approximately 3,508 fasl by April 2023, 14 feet lower than the reservoir's 2022 low point¹⁵. With the combined results of increased upstream dam releases, reduced downstream releases, and a 2023 snowpack that was ~170% of average, the low reservoir level outcome was narrowly averted. But it's critical to take stock of how close Lake Powell came to hitting minimum power pool.

13

https://static1.squarespace.com/static/5a46b200bff2007bcca6fcf4/t/620a935ebcb00a3f5258e71b/1644860263000/Future+on+Borrowed+Time.pdf

¹⁴ Trujillo, Tanya. Letter to Colorado River Basin State Managers on Coordinated Actions & DROA. (May 2, 2022)

¹⁵ https://www.usbr.gov/lc/region/g4000/24mo.pdf

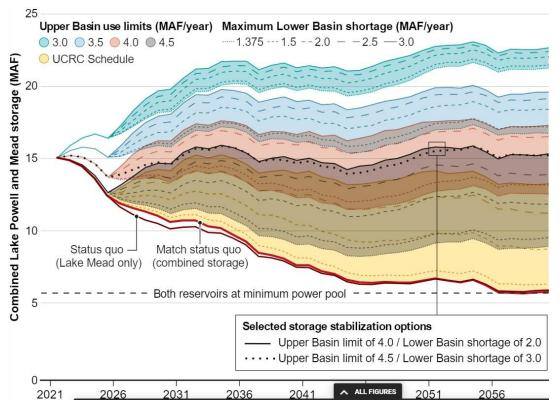


Figure from "What will it take to stabilize the Colorado River?", Science Magazine

The figure above, from Wheeler et al. in *Science*¹⁶, shows an array of future possibilities of combined storage totals between Powell and Mead, based on existing shortage curtailment schedules and different Upper Basin depletion (demand/use) scenarios. The figure shows that with climate impacts not getting worse, and significant reductions implemented from the Upper and Lower Basin, system storage **will still only stabilize, not increase**.

Based on the Wheeler et al. projections, if Basin states cannot come to an agreement on widespread reductions of consumptive use and/or climate continues to reduce runoff, storage at Powell and Mead will drop precipitously in the near future. As stated earlier, climate science predicts that runoff will get worse. Whether Basin states can agree to widespread cuts remains to be seen. The recent agreement reached by California and Arizona was a step in the right direction, but relies on extensive federal funding—a model that likely won't be sustainable in the future¹⁷.

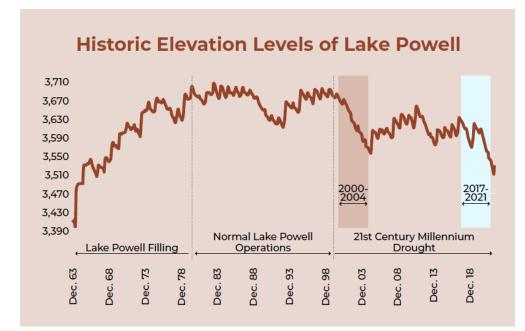
For another perspective of what the reservoir's future could look like and provide another possible prediction of what could happen in the years ahead, the analysis conducted by Utah Rivers Council, Glen Canyon Institute, and the Great Basin Water Network¹⁸ projected potential future Lake Powell water levels by simply using observed historical data. Two historical five-year periods were chosen and examined what Lake Powell's water level would be if future conditions

¹⁶ https://www.science.org/doi/10.1126/science.abo4452#

¹⁷ https://www.inkstain.net/2023/05/deadpool-diaries-nice-river-basin-ya-got-there/

¹⁸ https://www.glencanyon.org/wp-content/uploads/2022/08/Final-Antique-Plumbing-at-Glen-Canyon-Dam.pdf

resembled those observed in either of these periods¹⁹ The figure below shows the entire history of Lake Powell's water levels and illustrates the two color-coded periods used by the report to project future Lake Powell levels, from 2000-2004 and from 2017-2021.



Historic elevations of Lake Powell and the two historic periods chosen to forecast possible future declines

	Average unregulat- ed inflow to Lake Powell	Change in Lake Powell Storage	Change in Lake Powell Storage	Average Natural Flow at Lees Ferry	Decline in Natural flow from 20th Century Average
2000- 2004	5.8 million ac-ft	-120 feet	-13.8 million ac-ft	9.4 million ac-ft	38%
2017- 2021	7.8 million ac-ft	-65 feet	-5.5 mil- lion ac-ft	12.2 million ac-ft	20%

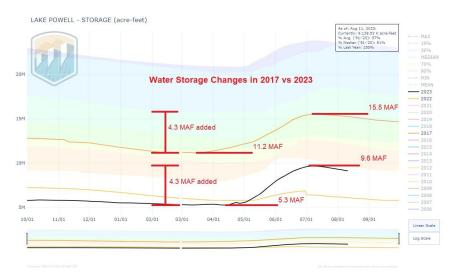
Summary statistics for two historical time periods used in analysis.

These two periods were chosen because they represent good 'new normal' and 'low end' projections for the Colorado River System. The 2000-04 period roughly conforms with the low-end projection of a 40% decline in Colorado River flows predicted by the current scientific

¹⁹ Bureau of Reclamation. Annual Operating Plan. (2021). https://www.usbr.gov/uc/water/rsvrs/ops/aop/AOP21.pdf. Bureau of Reclamation. Natural Flow and Salt Data. (2022). Bureau of Reclamation. 24 Month Study. (June 2022). https://www.usbr.gov/uc/water/crsp/studies/24Month_06.pdf

literature²⁰. The 2017-21 is similar to the 21st century average Colorado River flow of 12.3 million acre-feet and could be thought of as the recent new normal. The figure below shows Lake Powell's projected elevation level using these two historical periods.

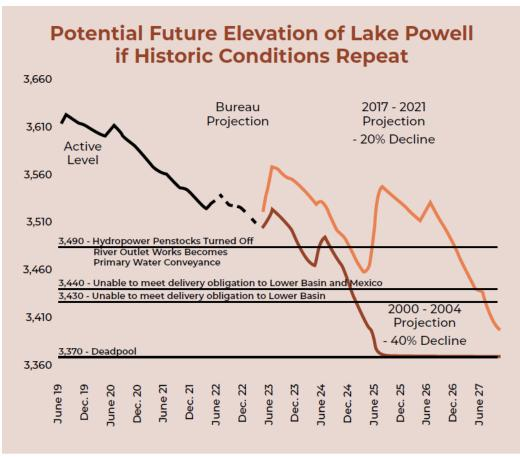
It must be noted that these projections do not include the historic water year of 2023. However, they are still relevant, especially when considering the 2017-2021 projection window. In 2017, Lake Powell experienced an increase of 4.3 million acre feet in storage volume, a nearly exact match of storage increase in 2023. (See graph below).



USBR graph with overlay text by Glen Canyon Institute

The study forecasted into the future using the two historic periods of 2000-2004 and 2017-2021, and projected that Lake Powell quickly drops to levels well below the critical elevation thresholds of 3,440 and 3,430 feet above sea level. This exercise was not meant to be a prediction that Lake Powell will follow either of these paths over this time frame. Projecting Lake Powell's future water levels with a high degree of certainty is very difficult, especially without incorporating potential future curtailments. This exercise demonstrates it is very possible that Lake Powell could drop to critical elevation thresholds in the near future.

²⁰ Milly, P. C., & Dunne, K. A. (2020). Colorado River flow dwindles as warming-driven loss of reflective snow energizes evaporation. Science, 367(6483), 1252-1255. Bradley Udall & Jonathan Overpeck, The Twenty-first Century Colorado River Hot Drought and Implications for the Future, 53 WATER RESOURCES RES. 2404 (2017).



Projected elevation of Lake Powell reservoir levels into the future from WY 2022 forward, given observed historical hydrologic periods of both 2000–2004 and 2017–2021.

4. The need to study full bypass of Glen Canyon Dam and model operations with low and no reservoir scenarios at Lake Powell

As demonstrated by the charts above and acknowledging Reclamations' own 5-year projections²¹, there is a significant enough likelihood of Powell dropping below power pool and near deadpool that Reclamation should have every operational tool available to manage the system in low system hydrologic scenarios. Currently those tools are unavailable, because of infrastructure limitations at Glen Canyon Dam, and the lack of predictive modeling utilizing alternative scenarios where Lake Powell is hydrologically drawn down to low levels or run-of-river level.

In an announcement on August 16th, 2022²², Reclamation outlined a number of actions it would take to address falling levels at Lake Powell. One of these actions states Reclamation will, "Take administrative actions needed to authorize a reduction of Glen Canyon Dam releases below 7 million acre-feet per year, if needed, to protect critical infrastructure at Glen Canyon Dam."

²¹ https://www.usbr.gov/lc/region/g4000/riverops/crss-5year-projections.html

²² https://www.usbr.gov/newsroom/news-release/4294?filterBy=year&year=2022

This action highlights one of the structural limitations at Glen Canyon Dam, specifically its ability to operate and move water downstream to the Lower Basin States and Mexico solely through use of the river outlet works for months or years at a time. Tanya Trujillo, former Assistant Secretary for Water and Science, in an announcement stated, "Glen Canyon Dam was not envisioned to operate solely through the outlet works for an extended period of time and operating at this low lake level increases risks to water delivery and potential adverse impacts to downstream resources and infrastructure." It's unclear that the physical structure of the river outlet works are capable of safely operating at full capacity for long periods of time.

The recent strategy from Reclamation²³ is centered around propping up Lake Powell enough to meet legal requirements through increased releases from upstream reservoirs, and reduction of releases downstream. These efforts will only work in the short-term and don't address the important structural problem of Glen Canyon Dam's inability to meet legal delivery requirements downstream.

Even with the significant efforts to prop up Lake Powell, the Drought Response Operations Agreement (DROA) acknowledges that these efforts may not be enough to avoid dropping below minimum power pool. Line 453²⁴ of the DROA document states that "if dry conditions persist or worsen, available storage volumes for potential adjustments or releases may be insufficient to protect the Target Elevation at Lake Powell. As such, Drought Response Operations may be ineffective and therefore futile."

In February of 2023, Reclamation hosted a webinar describing possible alternatives to re-engineer Glen Canyon Dam so that it may provide limited hydropower generation and continue delivering water at lower levels²⁵. The effort by Reclamation to have a discussion demonstrates there is an urgent need to begin the process of modifying Glen Canyon Dam. If the Colorado River is to survive the decades to come, and downstream users are going to receive water, then we have to plan for a time beyond salvaging some hydropower at Glen Canyon Dam. **Reclamation's ongoing efforts to study the structural modification of Glen Canyon Dam must be incorporated into any near or long term planning on Colorado River operations**. The implications of structural modifications should be vetted thoroughly, especially in consideration to its effects on the environment. Both upstream of the dam in Glen Canyon and downstream in Grand Canyon National Park.

a. Engineering limitations of Glen Canyon Dam

When Reclamation designed Glen Canyon Dam, it prioritized two things: (1) water storage to allow the Upper Basin States to store their unused apportionment of Colorado River water while

²³ https://www.usbr.gov/dcp/droa.html

²⁴https://www.usbr.gov/uc/DocLibrary/Plans/20220103-Draft-2022DroughtResponseOperationsPlan-508-UCRO.pdf?ct=t(October_Lo

²⁵ https://www.glencanyon.org/wp-content/uploads/2023/02/GCD-Low-Head-Hydropower-Modifications-alternatives-presentation.pdf

meeting their delivery requirements, and (2) hydropower generation²⁶. The dam was not designed to run at the low reservoir levels we face in the era of aridification.

The eight hydropower penstocks collect reservoir water at elevation 3,470 feet above sea level are the primary means of moving water downstream. Once the reservoir dips below minimum power pool, elevation 3,490 feet above sea level, the only way for the dam to release water is through the river outlet works located at elevation 3,374. The outlet works have a much more limited structural ability to release water, with diminishing capacity as the reservoir drops closer to them, a function of reduced head pressure²⁷. The figure below, from Futures of the Colorado *White Paper #1*, breaks down the maximum release capacity of the outlet works, assuming they are run at full capacity.

Maximum rate of discharge through the river outlets as a function of Lake Powell elevation∞					
Reservoir elevation, in feet above sea level	Maximum discharge through river outlets, in cubic feet per second	Maximum discharge rates through bypass tubes, in acre feet per year			
3,500	15,000	10,900,000			
3,490	14,650	10,600,000			
3,450	12,600	9,090,000			
3,440	11,400	8,280,000			
3,430	10,200	7,410,000			
3,420	8,800	6,370,000			
3,400	4,800	3,470,000			

Table from White Paper #1 demonstrating limited release capacity of river outlet works

5. The SEIS analysis of affected environment and environmental consequences is deeply flawed and misleading, especially regarding emerging ecological, cultural, and recreational resources in Glen Canyon, Cataract Canyon, Narrow Canyon, and the San Juan River.

Since the creation of the 2007 Interim Shortage Guidelines, new resources have emerged in Glen Canyon that were not accounted for in previous NEPA analyses. Given the significance of these resources under NPS responsibilities and the mandates of the Grand Canyon Protection Act, the DSEIS should have recognized and included an analysis of the importance of the

²⁶ Bureau of Reclamation. Technical Record of Design and Construction: Glen Canyon Dam and Powerplant. (1966). http://www.riversimulator.org/Resources/USBR/GCDtechnicalData.pdf

²⁷ Bureau of Reclamation. Technical Record of Design and Construction: Glen Canyon Dam and Powerplant. (1966). http://www.riversimulator.org/Resources/USBR/GCDtechnicalData.pdf

emerging recreational resources in the tributary rivers and canyons, including rafting and hiking in Glen Canyon, and recognize the impact that operational strategies will impact environmental resources including vegetation, wildlife, and archeological/cultural sites in Glen Canyon. Many of these resources were unaccounted for when Glen Canyon Dam was constructed and today require a different perspective on their management and protection.

a. NPS Mandates, Grand Canyon Protection Act, and Endangered Species Act

With ten national park units directly affected by Colorado River operations, NPS should play a significant role in developing and assessing operational strategies. They did in the Glen Canyon Environmental Studies (1982-1996) and should be afforded the same level of engagement now. The decisions made around how Glen Canyon Dam is operated will have widespread effects on areas and resources that fall under the jurisdiction of NPS. As NPS is responsible for "conservation of natural and cultural resources and administers visitor use"²⁸, it is essential that decisions around how to manage Lake Powell, Glen Canyon, Grand Canyon, and Canyonlands incorporate up-to-date information on changing and emerging resources in those park units.

Additionally, Public Law 102-575, which includes the Grand Canyon Protection Act requires that Glen Canyon Dam be managed "in such a way as to protect, mitigate adverse impacts to and improve the values for which Grand Canyon National Park and Glen Canyon National Recreation Area were established, including, but not limited to natural and cultural resources and visitor use²⁹." Public Law 102-575 has not been repealed and as such has to be acknowledged and used to establish the parameters of any EIS analysis.

Reclamation must plan and manage for Endangered Species Act compliance not just in Grand Canyon national park, but for Glen Canyon National Recreation Area. This EIS relies on minimal species monitoring in the "restoration zone" of GCNRA (above reservoir level and below 3,700), but **the extensive emerging ecosystems could provide habitat for threatened and endangered species**. This is something that was alluded to in the Draft SEIS³⁰, which stated, "Declining reservoir elevations in Lake Powell and Lake Mead have exposed deltaic sediments through which the Colorado River has carved a new channel. In Lake Powell, new channels—each about 30 miles long—have formed in the Colorado River and the San Juan River inflow. Razorback sucker and a few Colorado pikeminnow have been detected in these inflow areas." But the analysis of biological resources mentions nothing about monitoring of the fauna inhabiting Glen Canyon's restoration areas, like birds, beaver, deer, and bighorn sheep. GCl³¹, participating experts,members of the public have documented the presence of wildlife in the restoration zone, like the sighting of a Mexican Spotted Owl (threatened species) was seen in an emerged side canyon in GCNRA in 2022.³² However **NPS has not done any significant monitoring that would inform decision makers about potential impacts to threatened or**

²⁹ Grand Canyon Protection Act of 1992, P.L. 102-575, Sec. 1802(a).

²⁸ <u>https://www.usbr.gov/lc/region/programs/strategies/RecordofDecision.pdf</u>, page 3

³⁰https://www.usbr.gov/ColoradoRiverBasin/documents/NearTermColoradoRiverOperations/20231019-Near-termColoradoRiverOper ations-RevisedDraftEIS-508.pdf

³¹ https://www.instagram.com/reel/CywQhSEyB3T/?utm_source=ig_web_copy_link&igshid=N2ViNmM2MDRjNw==

³² https://www.sltrib.com/news/environment/2022/08/28/glen-canyons-side-canyons-spring/

endangered species in Glen Canyon's restoration zone. Any decisions made about how much water to store in Glen Canyon could have a significant impact on endangered and threatened species in Glen Canyon's restoration zone. The lack of any such analysis of those biological resources is a fatal flaw of this Draft SEIS.

b. Emerging Resources in Glen Canyon tributary canyons

Geologic Wonders

Glen Canyon National Recreation Area has experienced extreme changes in the past 20 years as Lake Powell water levels have receded. As of spring 2023, over 100,000 acres of land that were once inundated under Lake Powell had emerged³³. Unique geologic and natural features like Cathedral in the Desert, Gregory Bridge, La Gorce Arch, and countless waterfalls, grottos, alcoves, and other natural wonders once again became highlight features of the park unit. These one-of-a-kind features are what inspired former Interior Secretary Harold Ickes to propose making Glen Canyon the central part of a larger Escalante National Monument in the 1930's, and what inspired countless western writers like Wallace Stegner, who said Glen Canyon would have made a "superb national park". The emergence of these emerging treasures have garnered attention from national³⁴ and international media outlets, and have even been used for tourism promotions by GCNRA concessionaires³⁵. When the level of Lake Powell rises, these features are submerged by the reservoir, and are effectively lost to visitors.

The DSEIS's analysis of these geologic and visual resources is woefully inadequate for such a significant part of the Colorado Plateau. The SEIS only mentions two "attraction features" in its analysis: Cathedral in the Desert and the backs of Glen Canyon and Hoover Dams. **Glen Canyon is home to hundreds if not thousands of visual/recreational attractions. Ignoring the impact of reservoir inundation on these attractions is a fatal flaw in the DSEIS.**

Reestablishing Vegetation

As the reservoir levels have dropped, a large-scale ecological succession is taking place in Glen Canyon and its side canyons, tributary rivers, and streams. In Spring of 2023, with over 40 new miles of the Colorado River flowing once again in what used to be the northern reach of Lake Powell, 40 miles on the San Juan River, 13 miles flowing on the Escalante River, 10 Miles on the Dirty Devil River, and hundreds of linear miles of creeks and stream flowing in the 100-plus side canyons of Glen Canyon, the ecosystems surrounding Glen Canyon are rebounding³⁶.

In many once-drowned tributary canyons of Glen Canyon, well-established groves of native species like Goodings Willow, Coyote Willow, and Fremont Cottonwoods are thriving³⁷. These riparian forests are of great significance in many places throughout the Colorado River Basin, with resource managers going to great lengths to restore and protect them. Recent research

³³ Root, J. C., & Jones, D. K. (2022). Elevation-area-capacity relationships of Lake Powell in 2018 and estimated loss of storage capacity since 1963 (No. 2022-5017). US Geological Survey.

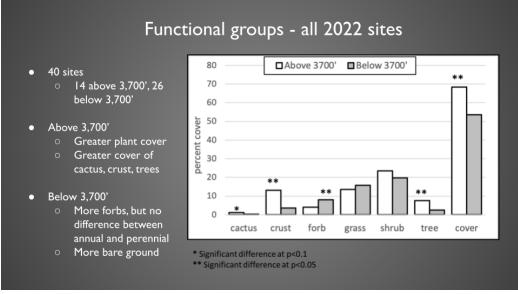
³⁴ https://www.newyorker.com/magazine/2021/08/16/the-lost-canyon-under-lake-powell

³⁵ https://marketing.revinate.com/public/promotion/view-in-browser/message-log/97e341cc-9266-4408-9b84-e434c4f437c8

³⁶ https://www.sltrib.com/news/environment/2022/08/28/glen-canyons-side-canyons-spring/

³⁷ https://content.jwplatform.com/previews/6H3H1RhH

has documented the return of plant life in the emerged canyons, which is many places has an abundance of native plant species such as globemallow, wirelettuce, scorpion weed, sacred datura, four wing salt bush, matted crinkle mat, wooly plantain, Jone's blue star, woody aster, desert trumpet, milkvetch, sticky brittle bush, purple three awn, common pepperweed, threadleaf sunflower, Indian rice grass, sand sage, and prickly pear cactus³⁸.



Graph by Seth Arens, WWA 2023³⁹

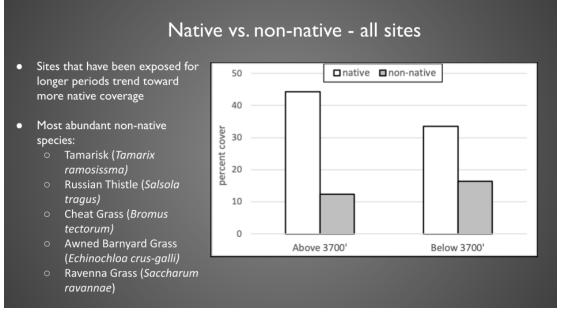
A new and ongoing vegetation survey⁴⁰ led by researcher Seth Arens of Western Water Assessment is looking at the vegetation composition in emerged areas in Glen Canyon, and has found that areas that have been out of water for more than 2-3 years are generally dominated by native plant species like willow and cottonwoods⁴¹. As of summer 2023, the survey has established 89 transects in 20 locations throughout Glen Canyon.

³⁸ Babtiz, Kendra, MPP. The Botanical Recovery of 50-Mile Canyon, *Hidden Passage: The Journal of Glen Canyon Institute*, issue XXV, Fall 2019 https://www.glencanyon.org/wp-content/uploads/2020/02/Hidden-Passage-25.pdf

³⁹ https://www.youtube.com/watch?v=Yfyb6dNLsx0

⁴⁰ https://wwa.colorado.edu/sites/default/files/2023-06/CataractCanyonPoster_051123.pdf

⁴¹ https://www.youtube.com/watch?v=Yfyb6dNLsx0



Graph by Seth Arens, WWA 202342

It should be noted that the findings of this vegetation survey are a stark contrast to the descriptions of emerging ecosystems in the DSEIS. The impact analysis of that EIS acknowledges on page 238 that **the agencies lack any reliable data on new vegetation in Glen Canyon**, stating,"vegetation monitoring does occur in the upland areas of the recreation area, but no studies have been conducted on the riparian habitat along the lakeshore."⁴³ Then it contradictingly claims,"currently, tamarisk and Russian thistle are the dominant vegetation type along the shores of Lake Powell. Dense stands of tamarisk displace native plants, degrade wildlife habitat, reduce livestock forage, limit human access, interfere with the natural fluvial process, and increase the risk of severe wildfires."

On Page 65, the DSEIS claims that the drops in reservoir levels in Glen Canyon are, "resulting in short-term changes to riparian vegetation, including an increase in invasive plant species and loss of suitable habitat for native plant species." **This description of new vegetation and ecological succession in Glen Canyon is woefully inaccurate**, and based on outdated, anecdotal, or non-existent data. In order for decision makers to accurately weigh the impacts of water operations on the ecosystems in Glen Canyon, a thorough study of its ecosystems must be incorporated into the decision making assessment and process.

New Wildlife Habitat

The DSEIS also erroneously claims the emerging vegetation is harming wildlife. This couldn't be further from the truth. Abundant wildlife has been documented in emerged canyons of Glen Canyon including bighorn sheep, mule deer, coyote, bobcat, beaver, river otter, numerous birds,

⁴² https://www.youtube.com/watch?v=Yfyb6dNLsx0 43

https://www.usbr.gov/ColoradoRiverBasin/documents/NearTermColoradoRiverOperations/20231019-Near-termColoradoRiverOperations-RevisedDraftEIS-508.pdf

lizards and snakes⁴⁴. Dozens of invertebrate species such as bees, beetles, and dragonflies have also been documented in the emerged areas⁴⁵. These emerging landscapes provide native species the ability to compete with non-native species and to add to the ecological integrity of the Colorado River system. They may also be providing streamside habitat for threatened or endangered species such as the Willow Flycatcher or Yellow Billed Cuckoo. The western United States has lost thousands of acres of habitat for native species due to various forms of development and use. As such, it is of the utmost importance to recognize Glen Canyon's unique place in the landscape for both human and non-human species and they should have been considered in the analysis of the DSEIS.

Archeology

Glen Canyon is home to thousands of archeological sites that have been inundated by the water behind Glen Canyon Dam. Many of these culturally significant archaeological sites, including structures and rock art, have emerged along with other resources⁴⁶⁴⁷. The DSEIS failed to recognize impacts of reservoir operations on these socially and culturally important resources. With the 65 foot rise of Lake Powell in Summer 2023, 30,000 acres⁴⁸ of lake shore and tributary canyon were once again submerged, which re-drowned exposed archaeological sites, likely causing additional damage beyond what occurred when the reservoir first filled. The DSEIS highlights potential impacts to these sights after emerging from the reservoir, but fails to acknowledge the impact of being re-inundated by the reservoir. Any decision to "prop up" Lake Powell, even at low levels like 3,520', increases the likelihood that other archeological resources are re-inundated, which happened to sites during runoff in 2023.

The Glen Canyon landscape has cultural, social, and historical significance to multiple Colorado River Basin indigenous tribes, early Mormon settlers, and to many early explorers and river runners. The future management of these resources should include a different approach than was used in the late 1950's and early 1960's when the Department of the Interior only focused on 'recovery of artifacts". The SEIS lacked any reference to tribal input on the management of reservoir operations to these resources.

c. Emerging resources in Colorado and San Juan Rivers

Cataract Canyon, located below the confluence of the Green and Colorado Rivers, is home to some of the most notorious whitewater in North America. It is known by many river rafters and guide companies as "Utah's Grand Canyon". When Lake Powell was full, the flowing river and whitewater rapids of Cataract Canyon ended below Big Drop 3 Rapid, which is also the boundary between Canyonlands National Park and Glen Canyon National Recreation Area.

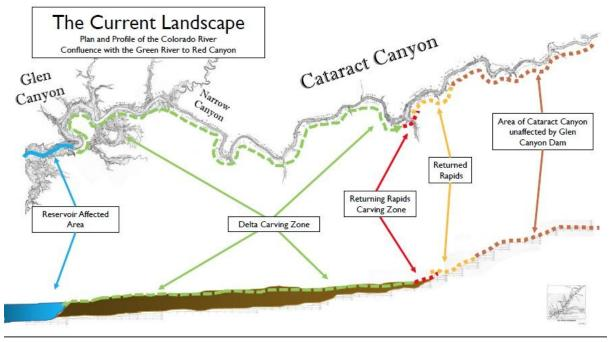
⁴⁴ McGivney, Annette, *Resurrection: Glen Canyon and a New Vision for the American West,* 2009, Braided River Publishing 45 https://www.glencanyon.org/13220-2/

⁴⁶ https://www.sltrib.com/news/2022/10/24/cultural-sites-are-being/

⁴⁷https://www.knau.org/knau-and-arizona-news/2022-05-12/archaeological-sites-once-thought-lost-under-lake-powell-reappear-as-w ater-drops

⁴⁸ Root, J. C., & Jones, D. K. (2022). Elevation-area-capacity relationships of Lake Powell in 2018 and estimated loss of storage capacity since 1963 (No. 2022-5017). US Geological Survey.

Since Lake Powell's decline from its most recent peak in 1999, the Colorado River in Cataract Canyon has reestablished itself in what used to be a reservoir.



Map and cross section of emergent sections of Colorado River entering Glen Canyon. Returning Rapids 2022 Field Binder.

What was left behind from Lake Powell's retreat are massive sediment deposits in the Cataract, Narrow Canyon (just downstream), and upper Glen Canyon. Over the years, a large amount of reservoir sediment in Cataract has been scoured away, and the natural characteristics of the Colorado have begun to reestablish. This transformation has been documented extensively by The Returning Rapids Project⁴⁹, which has conducted numerous research trips in the reemergence area with coordination from NPS, USGS, GCMRC, and multiple researchers from the University of Utah and Utah State University.

Cataract Canyon is 41 miles long and historically had 49+ rapids in its approximately 400 feet of gradient. Out of those 41 miles, 24 were affected by the reservoir and its resulting sediment delta. Out of the 49+ rapids, all but 23 were impacted by the reservoir and then covered by the sediment delta. Since the retreat of the reservoir beginning in the mid 2000s, 7 major rapids have since reemerged. In spring of 2023, there were approximately 44 miles of flowing river in the mainstem Colorado River that were once inundated⁵⁰.

In Cataract Canyon, the return of the river and its whitewater rapids have created a recreational experience that hasn't been available since the reservoir first drowned the canyon. **3,000 to**

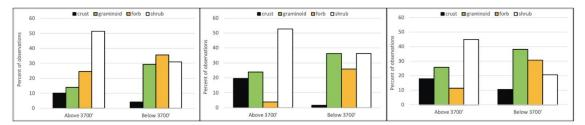
⁴⁹ https://www.returningrapids.com/

⁵⁰ Returning Rapids 2023 Field Binder

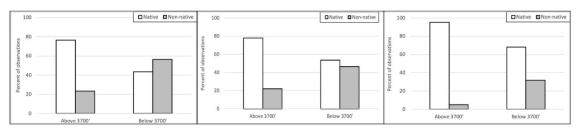
4,000 visitors to the park unit raft down this section of river every year⁵¹. The prospect of a returning river rafting economy to Glen Canyon has been discussed publicly by former GCNRA superintendent Billy Shott⁵². The rapids that have returned in lower Cataract Canyon add a significant experiential value to a Cataract Canyon trip — one of Utah's most popular rafting destinations and most popular expeditions from outfitting companies around the region. For most of the past 5 years, there has been river current all the way to the Hite area, and parties can run Cataract without the use of motors — which reduces the overall carbon footprint of this recreational activity.

There has also been significant ecological succession on the mainstem Colorado River in Cataract Canyon below full pool elevation. Vegetation surveys by Seth Arens of Western Water Assessment⁵³ have shown a snapshot of what those plant assemblages look like from survey work at several sites at tributary canyons within Cataract. A summary of the study states:

"Across all sites and years, 44 vascular plant species were observed in belt transects. At sites above 3,700 feet and not flooded by Lake Powell, 41 plant species were observed; at sites below 3,700 feet, 28 plant species were observed. Plant species present in transects were generally typical to Colorado Plateau upland desert and riparian ecosystems. Several previously flooded sites were dominated by native shrub species (coyote willow and seep willow), had lower abundance of non-native plants and native shrubs were generally more abundant than the non-native tamarisk."



Percent of plant species observations by plant functional group, including a category for cryptobiotic crust and site elevation from belt transects at all sites in 2019 (left), 2020 (center) and 2021 (right).



Percent of native and non-native plant species observations grouped by site, above (not flooded) or below (flooded) 3,700 feet, from belt transects at all sites in 2019 (left), 2020 (center) and 2021 (right).

Charts on Cataract Canyon vegetation above and below elevation 3700 ft. Seth Ares, WWA.

⁵¹ Returning Rapids 2023 Field Binder

⁵² <u>https://lakepowellchronicle.com/article/the-future-of-gcnra-lake-powell</u>

⁵³ https://wwa.colorado.edu/sites/default/files/2023-06/CataractCanyonPoster_051123.pdf

On the San Juan River, a similar emergence of the river corridor has taken place with the retreat of Lake Powell. In Spring of 2023, there were approximately 45 miles of flowing river into areas once submerged by Lake Powell. The geographic characteristics of the San Juan River are different from the mainstem Colorado: the river gradient is less steep, and the pre-dam river channel was much wider with areas where the river braided through wide shallow reaches.



A group of river boaters camped at the mouth of Nokai Canyon on the San Juan River in April 2023 - an area that used to be submerged by Lake Powell. Returning Rapids 2023 Field Binder. Elliot Ross Photo.

At full pool in the 1980s-2000, the reservoir backed the river up all the way to Grand Gulch. As the reservoir level receded in the 2000s, the aggradation of sediment did not. It's possible that the full pool level being near Paiute Farms greatly amplified the area's ability to trap sediment. The continued backfill traveled upstream several more miles, covering the river corridor and rapids with sediment up to 40 feet **above Lake Powell's full pool line**⁵⁴.

⁵⁴ Returning Rapids 2023 Field Binder

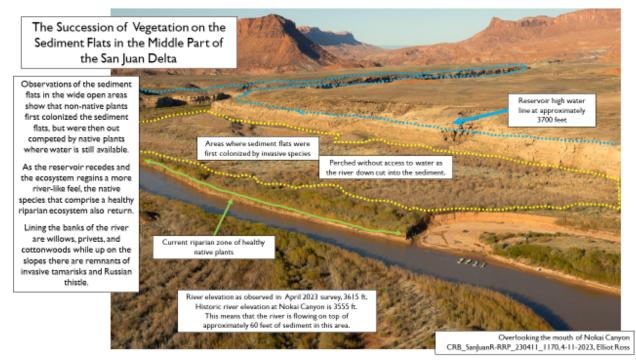


Image highlighting new vegetation on the emerged riparian corridor of the San Juan River near Nokai Canyon. Returning Rapids 2023 Field Guide. Elliot Ross Photo.



Rafter floats next to a large grove of cottonwood trees on the San Juan River at elevation ~3,630 ft.

The rapidly changing river corridors of the Colorado and San Juan Rivers are providing new recreational opportunities in GCNRA that didn't exist in the 2007 Interim Guidelines, as well as large-scale ecological succession. These emerging areas are enhancing the ecosystem and helping to provide habitats for listed and endangered species.

On page 303 of the Draft SEIS, the document states, "Whitewater boating is the key recreational activity in the Grand Canyon from Lees Ferry to the Diamond Creek or Pearce Ferry take-outs. Other reaches are not predominantly whitewater localities; therefore, they will not be discussed in this section." It fails to acknowledge anything about the returned river corridor in Cataract Canyon and flowing river on the San Juan. Referring to this area solely as "Lake Powell" and not Glen Canyon demonstrates that reservoir recreation is favored over river recreation or ecosystems. This section solely discusses the potential impacts to reservoir and reservoir-based recreation. There is no mention of how to manage both the rivers *and* the reservoir operations on these sections of river, the DSEIS should have included them in its analysis. The National Park Service needs to acknowledge that there are dozens (if not hundreds) of miles of flowing river within Glen Canyon National Recreation Area, and the American public deserves to get an accurate assessment of the recreational resource values within Glen Canyon.

6. The need to consult tribes on impacts to Glen Canyon Resources

According to the National Park Service, 19 American Indian tribes and bands have an association and cultural affiliation with Glen Canyon — including contemporary descendants of the people who left behind the thousands of archeological sites in the canyon⁵⁵. The Navajo, Hopi, Ute, Southern Paiute, Zuni and Puebloan tribes all have deep connections to Glen Canyon, and consider it to be part of their ancestral homelands. When the canyon was flooded, hundreds of tribal members were displaced⁵⁶ — their homes, farms and sacred sites drowned⁵⁷. As more ancestral lands emerge from the reservoir, there is an opportunity for the federal government to develop cooperative tribal management associated with their historical use of the area. Recreational and other experiential economic opportunities exist for guiding, like the Hualapai tribe does in the Grand Canyon, or the Navajo Nation does in Antelope Canyon. The DSEIS should have consulted tribal leadership on management of Glen Canyon's emerging archeological, ecological, and recreational resources.

7. The need to for a sediment management plan in Glen and Grand Canyon

With the combination of Lake Powell's retreat and the massive amounts of sediment accumulating in Glen Canyon every year, massive sediment deltas are emerging and consistently moving in Glen Canyon, and deserved careful consideration in operational strategies under the SEIS NEPA process.

These deltas are moving down through the mainstem river canyons. In the coming 20-50 years these "mud glaciers"⁵⁸ will greatly affect the viability of the reservoir's storage capacity. In areas

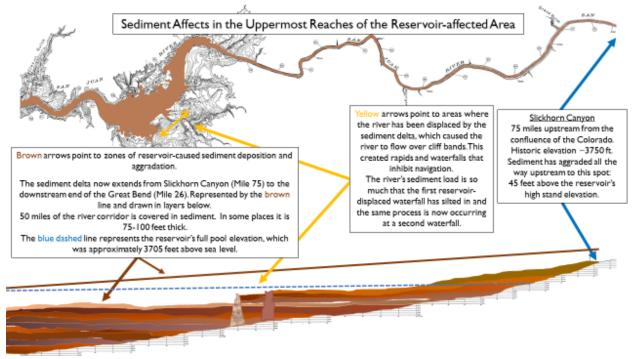
⁵⁵ https://www.nps.gov/glca/learn/management/foundation-document.htm

⁵⁶ https://digitalrepository.unm.edu/hist_etds/21/

⁵⁷ Graham, Taylor. Oral Histories: Charley Bulletts on Glen and Grand Canyon, *Hidden Passage: The Journal of Glen Canyon Institute*, issue XXVI, Fall 2020 https://www.glencanyon.org/wp-content/uploads/2021/02/Hidden-Passage-Final-Version-2021.pdf
⁵⁸ https://www.kunc.org/environment/2022-08-04/a-mud-caked-terra-incognita-emerges-in-glen-canyon-as-lake-powell-declines-to-his toric-low

where the reservoir once was, mitigation efforts need to be taken where the sediment is damaging resources.

On the San Juan River, the original river channel has been displaced causing a waterfall at Paiute Farms, which will create challenges for future rafting recreation and ecological challenges. The lack of riverine ecosystem connectivity at the falls has impacts on native fish populations. The waterfall has blocked upstream sediment from the San Juan, impacting not just the newly flowing sections of river below Lake Powell's full pool level, but even causing river sediment to back up farther upstream⁵⁹. A sediment management plan should include some monitoring of the Paiute Farms waterfall and how it is impacting resources above the 3,700 elevation level.



Graphic showing sediment cross sections and waterfall formations on the San Juan River. Returning Rapids 2023 Field Binder.

It's believed a similar waterfall may soon develop near Hite at the end of Narrow Canyon⁶⁰. The emergence of such a waterfall would create a significant safety hazard and impact the recreation opportunities for private boaters and outfitters who utilize that section of river. If a reservoir-caused waterfall forms near the Hite area, Reclamation must assess the feasibility of dredging or directing the river back in its original channel.

Any near or long term operation plans must include development of a comprehensive sediment plan in Glen Canyon. This plan should address issues related to waterway access (river or reservoir), resource impacts, and resource remediation above areas where the reservoir will

⁵⁹ Gene Stevenson, March 2000

⁶⁰ https://www.sltrib.com/news/2022/04/03/waterfall-could-soon-form/

likely not be anymore. Understanding the sediment dynamics will allow the National Park Service, the Bureau of Reclamation and the State of Utah to actively manage infrastructure and public safety programs within Glen Canyon National Recreation Area. The recently completed USGS sediment survey of Lake Powell should form one of the elements of this assessment.

Similarly, Reclamation and the Park Service must create a plan for the sediment movement at the Delta of the Colorado River and Lake Powell. Studies must be in place to decide how and what to do with the "glacier" of fine sediment working its way into the canyon.

8. The need to assist NPS in planning for a Glen Canyon in the 21st century

With conditions changing so rapidly on the ground in Glen Canyon National Recreation Area, it will be vital for any operational strategies to provide the resources to assist NPS in planning for adapting to new physical realities at the park. GCNRA's management plan has not been updated since 1979⁶¹. GCNRA develops its facilities planning based on projections and guidance from Reclamation⁶² The recreation landscape at the park is changing at speeds that are almost impossible for the park to keep up with. Last year, there was a two month period where nearly every boat ramp at the reservoir was non-operational, with boat ramps being extended and marinas being moved as quickly as possible. Hite and Dangling rope marinas have closed indefinitely.

GCNRA has stated recreational use on the emerged Colorado River in Cataract Canyon/North Glen Canyon has increased dramatically, as has land based recreation around the park⁶³. Yet, the takeout ramp for Cataract Canyon rafting trips near Hite, UT has repeatedly degraded in recent years, creating a safety hazard as well as deterring recreational visitation to the area. Recent communications from GCNRA have indicated possible plans for this access point, but with no timeline and a small budget, which could mean this serious safety issue could persist for years. **Public safety in a National Park cannot be left unattended or ignored.**

If Lake Powell is to be managed at low levels moving forward, the SEIS analyses must include planning for a permanent solution for the Hite boat ramp and the broader recreation area. Without a more comprehensive approach to the evolving recreation characteristics in the park, GCNRA will be forced to simply react to problems or ignore them as they come. While the disappearance of Lake Powell creates big challenges for many stakeholders, it has nonetheless created significant recreation opportunities in the park. The SEIS analyses and resource planning should have optimized management for this reality, pursuant to the mission of the NPS and Grand Canyon Protection Act.

9. The need to study operational alternatives that include reservoir consolidation and prioritization of Lake Mead

⁶¹ https://parkplanning.nps.gov/parkHome.cfm?parkID=62

⁶² https://www.nps.gov/glca/learn/changing-lake-levels.htm

⁶³ Glen Canyon Gazzette, volume 2, issue 1, August 5th, 2022

Many leading scientists and policy experts along the Colorado River have advocated for a management approach where Lake Powell and Mead are viewed as one unit of water storage, rather than two separate storage facilities⁶⁴. Some experts have even made the point that since Upper Basin users don't actually pull water from the reservoir, it is effectively a Lower Basin reservoir. Given the reality that Lake Powell narrowly avoided dipping below minimum power pool last year, and Reclamation is currently assessing re-engineering the dam to operate below deadpool, and a tremendous amount of emerged resources exist in Glen Canyon below its full pool elevation, the DSEIS should have modeled alternatives where Lake Powell is operated at low or even run-of-river levels. **These alternatives should include reservoir consolidation, and prioritization of Lake Mead as the Colorado River's primary storage facility.** The scenarios modeled should include a rule that utilizes Lake Powell as a backup facility, not to be filled past 3,550 except for emergency situations.

From a perspective of maximizing water supply, the two-reservoir concept might have made sense in the 1956 Colorado River Storage Project Act and again in the 1968 Colorado River Basin Act. The underlying assumption was that the system would be operated and managed at a near full level. The realities of climate change and the impacts it is having on basin hydrology now requires us to assess those assumptions of the original basin development and determine if they are still valid for looking forward. The Federal government is supposed to be forward looking for its citizens and this is an opportunity to do that.

A 2013 legal analysis by Larry McDonnel explored the concept, stating "There may be opportunities to put in place measures that would reduce the likelihood of a 75/10 shortfall such as using an accounting system to smooth out the annual variability of flows and even a relaxation of the requirement under certain circumstances⁶⁵." Additionally, it's crucial that any operational analysis assess options for Upper Basin states to store water in Lake Mead in the form of an Intentionally Created Surplus (ICS). Similar ICS tools were essential in the 2007 Interim Guidelines and provided a framework and incentive for water users to conserve⁶⁶.

Some policy experts have recently argued that the Upper Basin's delivery obligation is unsustainable in a dwindling river system. If the delivery obligation is changed, the primary purpose of Glen Canyon Dam will change as well. As Eric Kuhn, former Director of the Colorado River Water Conservation District, said at the Getches Wilkinson Annual Summer Conference in 2023⁶⁷, "If the risk of a curtailment on the Upper Basin... is off the table, then the purpose of Lake Powell becomes very different". In an operational scenario where the Upper Basin is no longer required to release 75 million acre feet every ten years at Lee Ferry, the Upper Basin could then be allowed to count its delivery further downstream at Lake Mead. Even in amounts lower than 7.5 million acre feet, the omission of the delivery obligation would open up more flexibility to consolidate storage in one reservoir versus the other in an effort to minimize

⁶⁴ https://qcnr.usu.edu/coloradoriver/files/news/fs-white-paper-6.pdf

⁶⁵ McDonnell, Larry, Potential Legal Issues under the Law of the River Associated with the Fill Mead First Proposal, *The Water Report*, Issue 112: June 15, 2013

⁶⁶ https://www.usbr.gov/lc/region/programs/strategies/RecordofDecision.pdf

⁶⁷ https://www.youtube.com/watch?v=OLXX8vyMf50, minute 1:21:00

evaporative and seepage losses, and optimize environmental conditions in Glen Canyon and Grand Canyon.

An accounting approach that prioritizes water storage in Lake Mead could offer flexibility to the system, encourage conservation in the Upper Basin, and may save 30,000-50,000 acre feet a year by avoiding higher ground-seepage rates in Glen Canyon⁶⁸. Though such an idea was considered outside the scope of previous NEPA analyses, it is now essential to look at as one of the potential options considering the current and anticipated hydrology of the Colorado River. Analyzing options for Upper Basin storage in Lake Mead in the SEIS process would have provided all stakeholders in the Basin the information needed to assess the best approach to water storage in the decades ahead.

Glen Canyon Institute and other signers to this letter support a scientific approach to assessing the impacts of Glen Canyon Dam on the resources of Glen Canyon and the Grand Canyon. We stand ready to support a scientifically based, transparent, and forward looking approach to future operations of the Colorado River. We encourage the Bureau of Reclamation to meaningfully include Colorado River Tribes in ensuring that in the process all aspects are considered equally and without bias.

Thank you for taking the time to consider our comments.

Sincerely,

Eric Balken, Glen Canyon Institute Mike DeHoff, Returning Rapids Project Zach Frankel, Utah Rivers Council Kyle Roerink, Great Basin Water Network John Weisheit, Living Rivers Ernie Atencio, National Parks Conservation Association

⁶⁸ https://qcnr.usu.edu/coloradoriver/news/wp1